

Wiltshire Highways Maintenance Programme Stonehenge Area Board

2024/25 - 2029/30

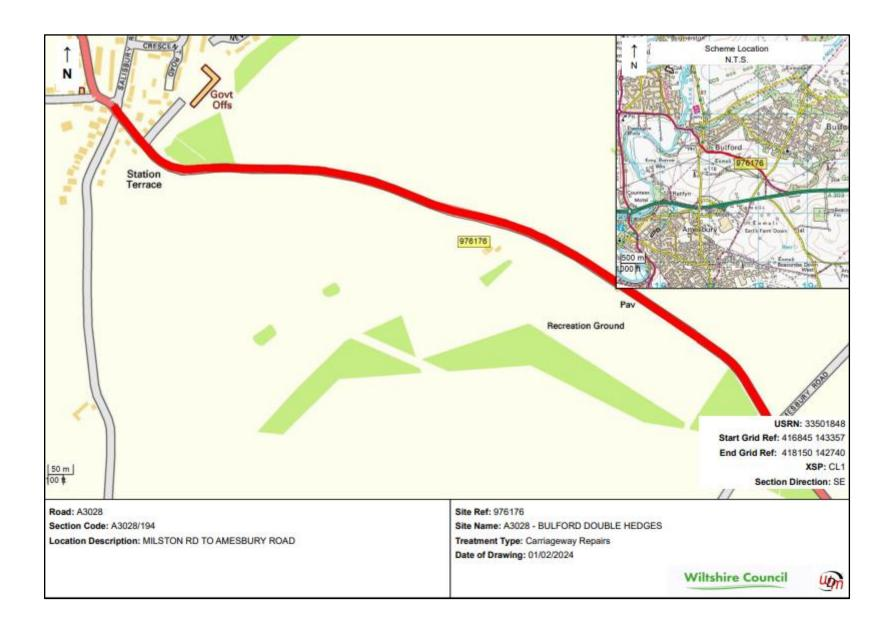
Version 1

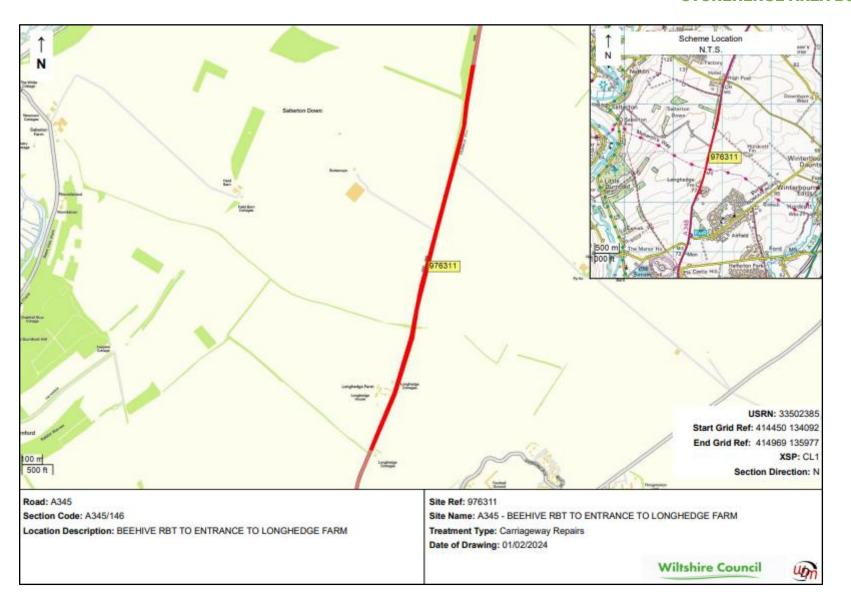
| ID | Road number | lifecycle number | General description | Description from | Description to | Treatment | Length | Year |
|--------|----------------|---------------------|---|---|---------------------------|------------------------|--------|---------|
| 976176 | A3028 | STON_22_0002 | A3028 BULFORD DOUBLE HEDGES | NEW RBT SALISBURY ROAD BULFORD | A303 | CARRIAGEWAY REPAIRS | 2186 | 2024/25 |
| 976311 | A345 | STON_22_0001 | A345 LONGHENGE FARM NEW RBT TO HIGHPOST | LONGHENGE FARM RBT | HIGHPOST | CARRIAGEWAY REPAIRS | 4525 | 2024/25 |
| 977047 | UC | STON_24_0007 | COLLEGE ROAD AND GLEBE ROAD DURRINGTON | B3085 CHURCH STREET NORTH AND SOUTH | END OF GLEBE ROAD | SURFACING | 480 | 2024/25 |
| 977059 | C290 | STON_24_0004 | HIGH STREET 30 MPH TO 30 MPH LIMIT FIGHELDEAN | 30 MPH | 30 MPH | MICRO ASPHALT | 722 | 2024/25 |
| 976231 | A338 | STON_24_0002 | A338 MILL CORNER | TBC | TBC | SURFACING | TBC | 2025/26 |
| 976320 | A345 | STON_25_0008 | A345 - A345 (MILL RD NEATHERAVON TO 30MPH) ENFORD | FITTLETON | NEW TOWN | SURFACE DRESSING | 1100 | 2025/26 |
| 976410 | A360 | STON_25_976410 | A360 SHREWTON TO TILSHEAD | A360 SHREWTON TO TILSHEAD | | SURFACE DRESSING | 3693 | 2025/26 |
| 976739 | B3083 | STON_25_976739 | B3083 STAPLEFORD | BUTTS HILL SOUTH JUNCTION | BUTTS HILL NORTH JUNCTION | SURFACE DRESSING | 550 | 2025/26 |
| 976852 | C32 | STON_25_0004 | RATFYN ROAD / TISBURY ROAD | A303 N SOLSTICE RBT | BULFORD A3028 | SURFACE DRESSING | 1090 | 2025/26 |
| 977038 | UC | STON_23_0004 | THE PACKWAY (RURAL PORTION) | B3082 ROLLESTONE EAST 40 MPH LARKHILL | 40 MPH LARKHILL | SURFACE DRESSING | 2630 | 2025/26 |
| 977040 | UC | STON_23_0006 | POLLEN LANE FIGHELDEAN | HIGH STREET FIGHELDEAN | DERESTRICTS HILLTOP | SURFACING | 350 | 2025/26 |
| 977041 | UC | STON_23_0003 | MEADWAY SHREWTON | AMESBURY ROAD | AMESBURY ROAD | SURFACING | 416 | 2025/26 |
| 977044 | UC | STON_24_0006 | MARINA CRESCENT | STONEHENGE ROAD | MARINA CLOSE | SURFACE DRESSING | ТВС | 2025/26 |

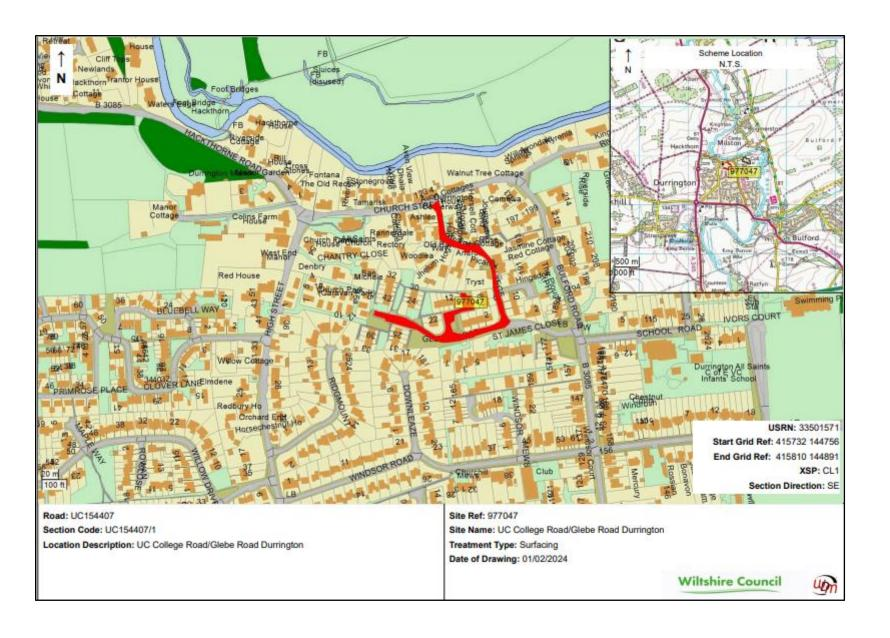
| ID | Road number | lifecycle number | General description | Description from | Description to | Treatment | Length | Year |
|--------|----------------|---------------------|--|------------------------------|--------------------------------|------------------|--------|---------|
| 977083 | C350 | STON_23_0005 | LONDON ROAD AMESBURY | A345 COUNTESS ROAD | KITCHENER ROAD | SURFACE DRESSING | 600 | 2025/26 |
| 979241 | C350 | STON_23_0007 | LONDON ROAD PART (AMESBURY) | BEACON CLOSE | NEW TESCO RBT | SURFACING | 210 | 2025/26 |
| 976315 | A345 | STON_21_0005 | A345 - STOCK BOTTOM RBT TO NORTH JUNC. SOUTHMILL HILL | | | SURFACE DRESSING | ТВС | 2026/27 |
| 976735 | B3086 | STON_25_0002 | SHREWTON LONDON ROAD AND THE PACKWAY | 30 MPH SHREWTON | BUSTARD CROSS ROADS | SURFACING | 1940 | 2026/27 |
| 976738 | B3086 | STON_25_0001 | B3098 BUSTARD CROSS ROADS TO A344 AIRMANS CORNER | B3098 BUSTARD CROSS ROADS | A344 AIRMANS CORNER | SURFACING | 1760 | 2026/27 |
| 976844 | UC/C293 | STON_25_0007 | NEWTON TONY | CHOLDERTON ROAD | SOUTH DERESTRICT | MICRO ASPHALT | 1510 | 2026/27 |
| 977023 | B3085 | STON_25_0003 | BULFORD ROAD DURRINGTON | RANGERS GARAGE RBT | UNCLASS THE HAM | SURFACING | 1030 | 2026/27 |
| 977049 | UC | STON_25_0006 | LITTLE LANGFORD | DUCK STREET | EASTERN END LITTLE LANGFORD | SURFACE DRESSING | 1600 | 2026/27 |
| 977060 | C292 | STON_25_0005 | UPPER WOODFORD | THE BRIDGE INN | 30MPH NETTON | MICRO ASPHALT | 420 | 2026/27 |
| 979207 | UC | STON_26_979207 | PORTON ROAD AND MAIN ROAD | PENDRAGON DRIVE RBT | PORTON DOWN ENTRANCE | SURFACE DRESSING | 620 | 2026/27 |
| 979237 | UC | STON_26_0001 | COLD HARBOUR AMESBURY | EARLS COURT ROAD | NEW SURFACE THE DROVE | MICRO ASPHALT | 370 | 2026/27 |
| 979238 | UC | STON_24_0011 | QUEENSBERRY ROAD AMESBURY | HOLDERS ROAD | END | SURFACING | 330 | 2026/27 |
| 979239 | UC | STON_24_0013 | SOUTHMILL ROAD AMESBURY | SALISBURY ROAD | END OF ADOPTED EXTENT | UNDER REVIEW | 330 | 2026/27 |
| 979266 | UC | STON_26_0002 | MILLGREEN ROAD ROBBINS RIDGE | BOSCOMBE ROAD | END / NEW SURFACE | MICRO ASPHALT | TBC | 2026/27 |
| 979269 | UC | STON_26_0006 | SCHOOL LANE AMESBURY | COLD HARBOUR AMESBURY | END | MICRO ASPHALT | 300 | 2026/27 |
| 976177 | A3028 | STON_27_976177 | A3028 - AMESBURY ROAD TO A303 (ONE WAY) | AMESBURY ROAD | A303 (ONE WAY) | SURFACE DRESSING | 610 | 2027/28 |

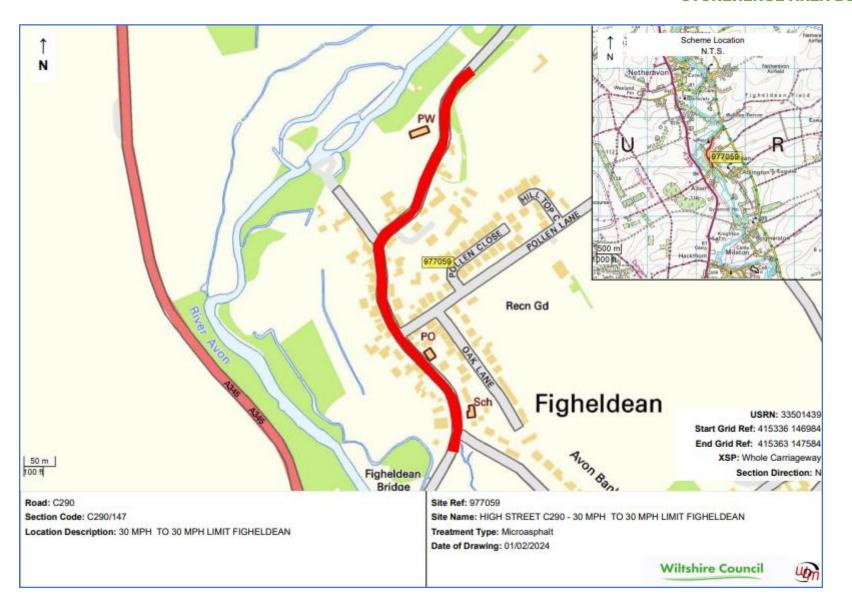
| ID | Road number | lifecycle number | General description | Description from | Description to | Treatment | Length | Year |
|--------|----------------|---------------------|---|-----------------------------------|---|------------------|--------|-----------------------------------|
| 976225 | A338 | SOUT_24_0015 | A338 - ENTRANCE TO HALE FARM TO C293 (THE OLD INN) | ENTRANCE TO HALE FARM | C293 (THE OLD INN) | SURFACE DRESSING | 1500 | 2027/28 |
| 979240 | B390 | STON_26_0007 | B390 MADDINGTON DOWN CHITTERNE ROAD | TANK CROSSING | TOP OF SLOPE | SURFACING | 700 | 2027/28 |
| 979243 | C32 | STON_27_979243 | 30 MPH ENFORD TO ENTRANCE CHISENBURY PRIORY | C32 30 MPH ENFORD | C32 ENT CHISENBURY PRIORY | SURFACE DRESSING | 750 | 2027/28 |
| 979265 | UC | STON_26_0005 | PARSONAGE ROAD | SALISBURY ROAD | EARLS COURT ROAD | SURFACING | 230 | 2027/28 |
| 979267 | C32 | STON_26_0003 | PENDRAGON DRIVE | BOSCOMBE ROAD | PORTON ROAD RBT | SURFACING | 240 | 2027/28 |
| 979268 | UC | STON_26_0004 | FLOWER LANE | SALISBURY ROAD | JOINT NR SALISBURY STREET | SURFACE DRESSING | 300 | 2027/28 |
| 979036 | A3028 | STON_23_0001 | A3028 DURRINGTON | A345 RBT. DURRINGTON | B3085 BULFORD ROAD | SURFACING | 976 | 2028/29 |
| 979275 | UC | STON_28_979275 | WESTSIDE (ALLINGTON) | EXTENTS | | SURFACING | 58 | 2028/29 |
| 976401 | A360 | STON_FF_976401 | A360 - C57(THE AVENUE) TO TRACK (TO POLICE RADIO STATION) | C57(THE AVENUE) TO TRACK (TO P | POLICE RADIO STATION) | SURFACE DRESSING | 7962 | Stonehenge Tunnel Programme |
| 976220 | A338 | STON_FF_976220 | A338 - DOWN BARN RBT TO | DOWN BARN RBT | C228 BIRDLIME X- RDS | UNDER REVIEW | 1249 | ТВС |
| 976229 | A338 | STON_FF_976229 | A338 GOMELDON | NORTH OF DORNBARN ROAD | BIRDLIME FARM | UNDER REVIEW | 1430 | ТВС |
| 977007 | B3085 | STON_24_0014 | B3085 HACKTHORN ROAD DURRINGTON | B3085 MARTINBUSHES | HIGH STREET DURRINGTON | UNDER REVIEW | 465 | ТВС |
| 977039 | UC | STON_23_0002 | UC THE PACKWAY PHASE 2 | BINGHAM ROAD FOOTEWAY | JUNCTION ROSS ROAD | SURFACING | 1158 | ТВС |
| 977045 | UC | STON_24_0010 | JAMES ROAD AMESBURY | HOLDERS ROAD | ANNETTS CLOSE | UNDER REVIEW | 334 | TBC |
| 977046 | UC | STON_24_0009 | HAMPSHIRE CLOSE BULFORD | CHURCHILL AVENUE | END (INCLUDE ADOPTED PART OF WILTSHIRE CLOSE) | UNDER REVIEW | 364 | ТВС |
| 977048 | UC | STON_24_0012 | BRAMLEY WAY AMESBURY | ORCHARD WAY | END | UNDER REVIEW | 488 | TBC |

| ID | Road number | lifecycle number | General description | Description from | Description to | Treatment | Length | Year |
|--------|----------------|---------------------|--|------------------|----------------|--------------|--------|------|
| 979497 | A345 | STON_FF_979497 | MARTINBUSHES TO HIGH STREET FIGHELDEAN | | | UNDER REVIEW | 3096 | ТВС |









Increased Highway Investment

In addition to the planned major maintenance sites listed, additional works across Wiltshire will be undertaken using the additional investment in road maintenance provided by Wiltshire Council. This funding will be used in two ways:

- a) To target sites most prone to potholes through a package of road resurfacing and localised repairs. These areas will be identified through analysis of customer reports, pothole repairs and local knowledge of areas of concern from the Local Highways Area Engineers. Special consideration will be given to C road and Unclassified roads.
- b) To undertake preventative maintenance using surface treatments, thereby extending the life of the current surface by up to 7 years. These sites will be identified using condition data.

Work to identify sites is currently underway.